

RAIL PROJECTS IN TURKEY AND FUTURE INVESTMENTS PLANS

Prepared by Turkish Ministry of Transport and Infrastructure



TÜRKİYE 2053 NET ZERO EMISSION APPROACH

HIGHWAY FREIGHT TRANSPORT SHARE* FROM %72 TO %57

RAILWAY

FREIGHT TRANSPORT SHARE* FROM %5 TO %22

IN THIS WAY WE WILL REDUCE CARBON EMISSIONS

THANKS TO OUR MEGA PROJECTS

MARMARAY, NORTH MARMARA MOTORWAY, YAVUZ SULTAN SELİM BRIDGE, ANKARA-NİĞDE MOTORWAY, İSTANBUL-İZMİR MOTORWAY, MENEMEN-ALİAĞA-ÇANDARLI MOTORWAY, MALKARA-ÇANAKKALE MOTORWAY AND 1915 ÇANAKKALE BRIDGE, İSTANBUL- ANKARA HSR LINE, BAKU-TIBLISI-KARS RAILWAY


25 MILLION TONNES

REDUCTION INCARBON DIOXIDE EMISSIONS

ACQUISITION OF THE BENEFIT IN EQUIVALENT CURRENCY 204 MILLION \$

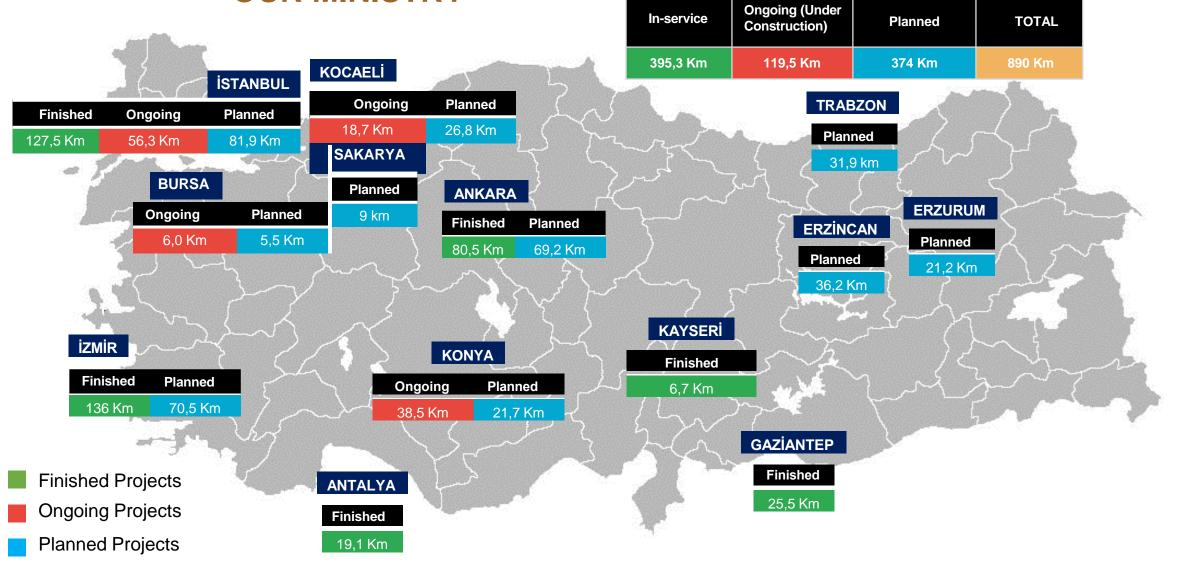
* International transports are included in the calculation of sectoral transport shares.

DOMESTIC AND NATIONAL RAIL SYSTEM VEHICLES



T.C. MINISTRY OF TRANSPORT AND INFRASTRUCTURE

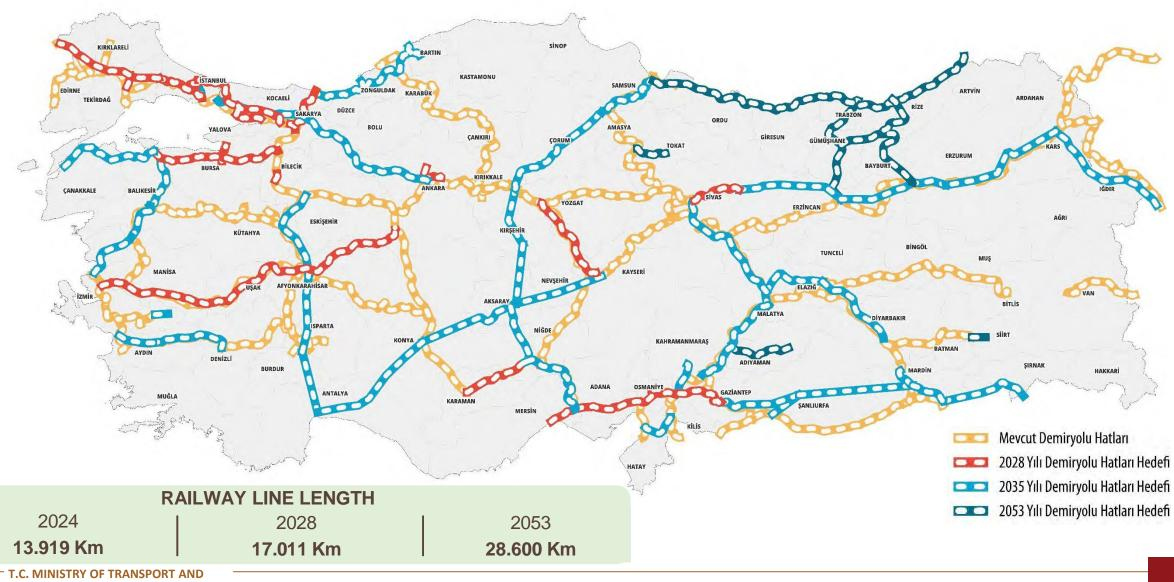
URBAN RAIL SYSTEMS UNDER THE RESPONSIBILITY OF OUR MINISTRY



T.C. MINISTRY OF TRANSPORT AND INFRASTRUCTURE

RAILWAYS - 2053





INFRASTRUCTURE



5-YEAR RAILWAY INVESTMENT TARGETS

WE AIM TO COMPLETE **3.092 KM** HIGH SPEED RAIL INVESTMENTS BY 2028.

ROUTE NAME	ROUTE LENGTH (KM)	LINE LENGTH (KM)
ANKARA-İZMİR HSR	508	1.016
MERSIN-ADANA-OSMANIYE-GAZIANTEP HSR	312,5	572
BANDIRMA-BURSA-YENİŞEHİR-OSMANELİ HSR	201	402
HALKALI-ÇERKEZKÖY-ISPARTAKULE HSR	76	152
YERKÖY-KAYSERİ HSR	142	284
ANKARA-İSTANBUL HSR COMPLETION	20	40
ÇERKEZKÖY-KAPIKULE HSR	153	306
KARAMAN-ULUKIŞLA HSR	135	270
SİVAS-ZARA HSR	25	50
TOTAL	1.572,5	3.092

EFFECTIVE USE OF RAILWAYS IN LOGISTICS SECTOR

LENGTH OF EXISTING INTERCONNECTION LINES 439 Km

NEW INTERCONNECTION LINE INVESTMENT UNTIL 2028

224 Km

TOTAL 663 Km AIMED TO REACH



T.C. MINISTRY OF TRANSPORT AND INFRASTRUCTURE



IMPORTANT RAILWAY PROJECTS UNDER CONSTRUCTION



BANDIRMA - BURSA - YENİŞEHİR - OSMANELİ HIGH SPEED LINE (201 KM)



Route Length: 201 KmDesign Speed: 250 Km/hrNumber of Stations: 9

Passenger Forecast : 30 Million Passengers/Year Freight Forecast : 59,7 Million Tons/Year



ANKARA - İZMİR HIGH SPEED LINE (508 KM)



Route Length: 508 KmDesign Speed: 250 Km/hrNumber of Stations: 9

Passenger Forecast: 13,3 Million Passengers/Year Freight Forecast : 90 Million Tons/Year



MERSİN - ADANA - OSMANİYE - GAZİANTEP HIGH SPEED LINE (312,5 KM)

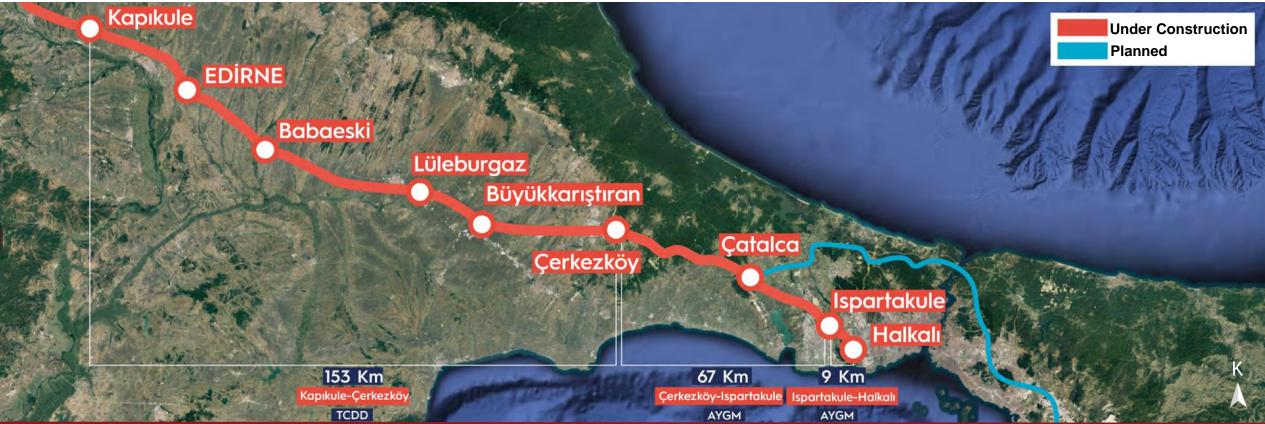


Route Length: 312,5 KmDesign Speed: 200 Km/hrNumber of Stations: 21

Passenger Forecast: 3,1 Million Passengers/Year Freight Forecast : 37,1 Million Tons/Year



HALKALI - KAPIKULE HIGH SPEED LINE (229 KM)



Route Length Design Speed : 229 Km : 200 Km/Sa Passenger Forecast: 3,4 Million Passengers/Year Freight Forecast : 9,6 Million Tons/Year



YERKÖY - KAYSERİ HIGH SPEED LINE (142 KM)



Route Length: 142 KmDesign Speed: 250 Km/hrNumber of Stations: 2

Passenger Forecast : 5,8 Million Passengers/Year Freight Forecast : 650 Thousand Tons/Year



KARAMAN - ULUKIŞLA HIGH SPEED LINE (135 KM)



Route Length: 135 KmDesign Speed: 200 Km/hrNumber of Stations: 4

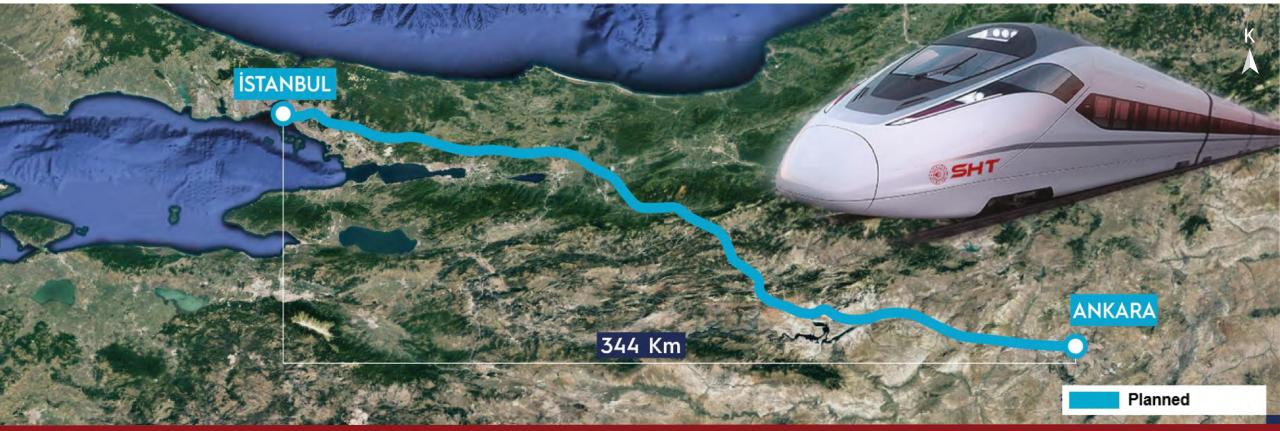
Passenger Forecast : 1 Million Passengers/Year Freight Forecast : 2,8 Million Tons/Year



IMPORTANT PLANNED RAILWAY PROJECTS



ANKARA - İSTANBUL SUPER HIGH SPEED LINE (344 KM)



Route Length: 344 KmDesign Speed: 350 Km/hrNumber of Stations: 2

Passenger Forecast: 38,9 Million Passengers/Year



NORTH MARMARA HIGH SPEED LINE (GEBZE - YSS BRIDGE - İSTANBUL AIRPORT - HALKALI) (120 KM)



Route Length: 120 KmDesign Speed: 200 Km/hrNumber of Stations: 4

Passenger Forecast : 33 Million Passengers/Year Freight Forecast : 30 Million Tons/Year



KARS - IĞDIR - ARALIK – DİLUCU (ZENGEZUR) RAILWAY LINE (224 KM)



Route Length: 224 KmDesign Speed: 160 Km/hrNumber of Stations: 5

Passenger Forecast : 5,5 Million Passengers/Year Freight Forecast : 2 Million Tons/Year



KIRIKKALE - ÇORUM - SAMSUN HIGH SPEED LINE (293 KM)



Route Length: 293 KmDesign Speed: 200 Km/hrNumber of Stations: 7

Passenger Forecast : 12 Million Passengers/Year Freight Forecast : 14 Million Tons/Year



AKSARAY - ULUKIŞLA - YENİCE HIGH SPEED LINE (192 KM)



Route Length: 192 KmDesign Speed: 250 Km/hrNumber of Stations: 3

Passenger Forecast: 4,5 Million Passengers/Year Freight Forecast : 28 Million Tons/Year



BLACK SEA COAST RAILWAY PROJECT (SAMSUN - HOPA - SARP) (509 KM)



Route Length: 509 KmDesign Speed: 250 Km/hrNumber of Stations: 37

Passenger Forecast : Following the completion of feasibility studies, passenger capacity will be determined.



